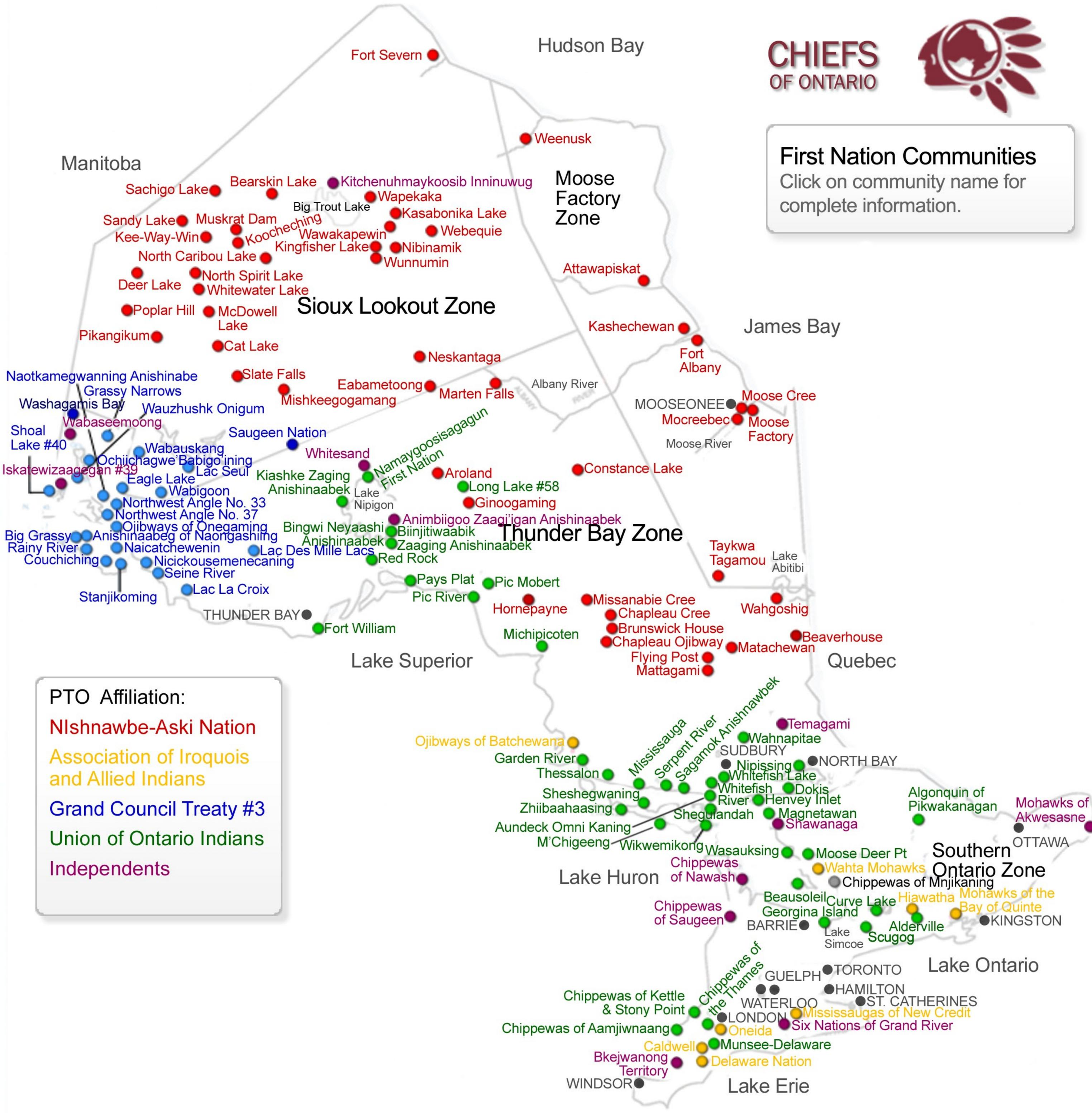



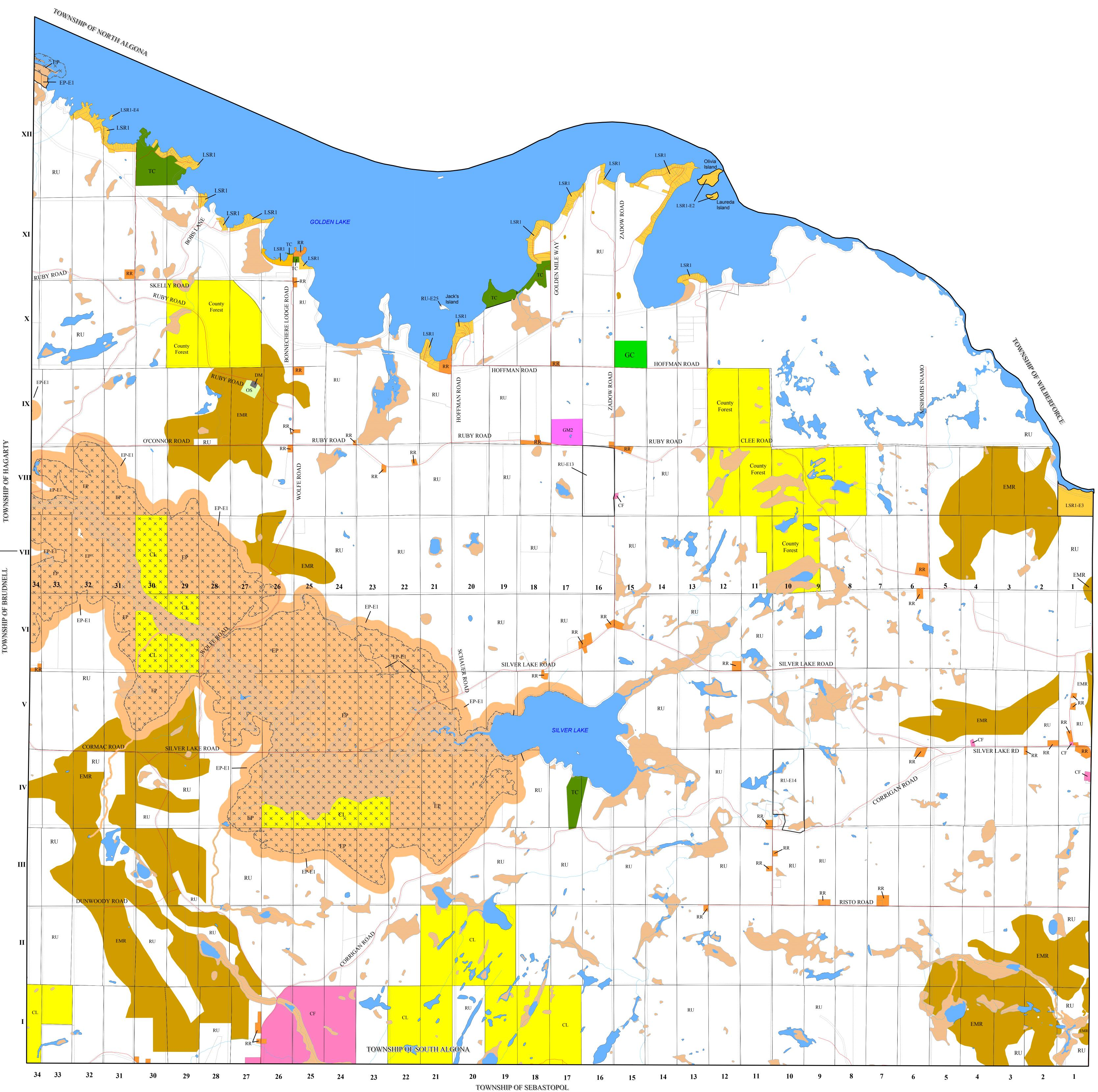
Appendix E Maps of Interest








- CU -



TOWNSHIP OF BONNECHERE VALLEY Comprehensive Zoning By-law Schedule "A-1"

Schedule A-1 (South Algona)

Legend Zoning Classes Community Facility (CF) Crown Land & County Forest (CL) Development (D) Disposal Industrial (DM) Extractive Industrial (EM) Extractive Industrial Reserve (EMR) Environmental Protection (EP) General Commercial (GC) General Industrial One (GM1) General Industrial Two (GM2) Highway Commercial (HC)
Limited Service Residential One (LSR1) Limited Service Residential Two (LSR2) Neighbourhood Commercial (NC) Open Space (OS) Residential One (R1) Residential Two (R2) Residential Three (R3) Residential Four (R4) Rural Residential (RŔ) Rural (RU) Tourist Commercial (TC)



Scale 1:16,000


Mapping compiled by Jp2g Consultants Inc. and GeoSolutions Consulting Inc. Digital base mapping provided by Ontario Ministry of Natural Resources and County of Renfrew. Date Prepared: October 2004, Revised March 27, 2006

GeoSolutions Jp2g Consultants Inc. Consulting

This is Schedule "A-1" to By-law Number _____ Passed the _____ day of _____

Signature of the Signing Officers.

Clerk Mayor



Jp2g Consultants Inc. Engineers - Planners - Project Managers 12 International Drive Pembroke, ON, K8A 6W5 tel: (613) 735-2507 www.jp2g.com

GeoSolutions Consulting Inc. 6367 McCordick Road North Gower, ON, K0A 2T0 tel: (613) 489-0550 www.geosolutions.com

Other Classes

